INFR/ABEL Capacity Strategy For timetable 2026





Table of Contents

Modifica	ations
Introduc	tion5
Geograp	hical Area7
Geogr	aphical Area (nationally)7
Releva	ant Border Points
Geogr	aphic Scope (International)
1. Exp	ected capacity of infrastructure in TT202610
1.1	Available Capacity Description
1.2	Additional Available Capacity 11
1.3	Reduced Capacity
2. Ten	nporary Capacity Restrictions12
2.1	Principles for TCR Planning12
2.2	Maintenance Windows 12
2.2.1	Introduction12
2.2.2	The Rotation Plan13
2.2.3	The Rotation Schedule13
2.2.4	Amplitude of maintenance Windows14
2.2.5	Capacity Based Planning (CBP)14
2.2.6	Maintenance on lines not included in the rotation plan
2.2.7	Planning of TCRs in CBP15
2.3	TCR Planning15
2.3.1	Main Phases15
2.3.2	TCR process – timeline17
2.3.3	Description of the process of planning and coordination of long-term works



2.	3.4	General Recommendations and Corridor Book Process	. 26
2.	3.5	International Coordination	. 28
2.	4	Expected Major impact TCRs	. 30
3.	Traf	ffic Planning Principles and Traffic Flows	. 31
3.	1	Traffic Planning Principles	. 31
3.	1.1	Capacity Model and Supply Scope	. 31
3.	1.2	Capacity Model and Supply Principles	. 32
3.	2	Traffic Flows	. 34
4.	Vali	dation	36



Modifications

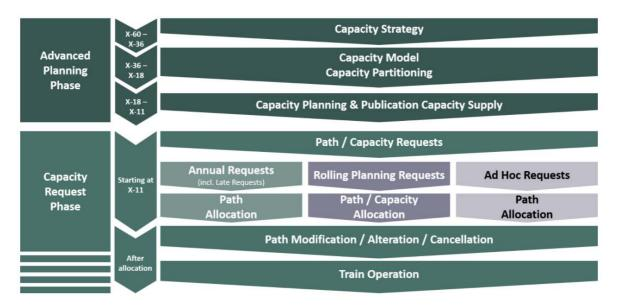
The following overview displays the most significant modifications compared to the capacity strategy for timetable 2025

chapter	content	
Modifications	New chapter on modifications compared to previous versions	
Introduction	Information on feedback possibilities	
Relevant Border Points	Addition of first SNCF Réseau border Aubange/Mont-St.Martin and CFL/ACF border Athus/Rodange	
1.2	Updated table	
2.3.5	Some extra explanation to the described principles have been inserted	
3.1	 Addition principles for capacity model and supply conception, including scope 	
3.2	 Addition Aubange/Mont.St-Martin Addition Athus/Rodange 	



Introduction

Within TTR, each Infrastructure Manager is expected to publish until X-36 (December 2022) its Capacity Strategy for Timetable 2026. General aim of the Capacity Strategy is to provide indication on key values of capacity planning, such as changes in infrastructure availability, temporary capacity restrictions as well as minimum bookable capacity for a given timetable. It is the earliest TTR planning instrument, based on which the Capacity Model (June 2024 for Timetable 2026) and the Capacity Supply (January 2025 for Timetable 2026) will be developed.





The present document

- meets the requirements of RNE's Capacity Strategy Handbook, version 2,
- focuses for timetable 2026, just as was the case for timetable 2025 on lines of international relevance, as described in chapter 0,
- encloses, beyond the description of the geographical scope, three main chapters:
 - > Expected permanent changes in Infrastructure Capacity,
 - > Expected Temporary Capacity Restrictions with major impact,
 - Expected Traffic Flows, whereby the values displayed are focused for Timetable 2026 on relevant border points within the geographical scope.



The Capacity Strategy targets Applicants as well as their end customers, Service Facilities and Terminals, Policy decision makers as well as any other stakeholder of rail capacity planning and allocation.

The present document is non-binding. It applies to Timetable 2026 and builds further on the document for timetable 2025, published in June 2022. Major changes compared to the previous timetable year version are indicated in the chapter 'modifications'. To align from the next version to the designed TTR timeline, it will be updated in the course of 2023 for Timetable 2027. It is endorsed by the appointed representatives of Infrabel.

From timetable 2027, Infrabel foresees to provide a draft version of the document to all stakeholders for consultation purposes, no later than September 30th 2023.





Geographical Area

Geographical Area (nationally)

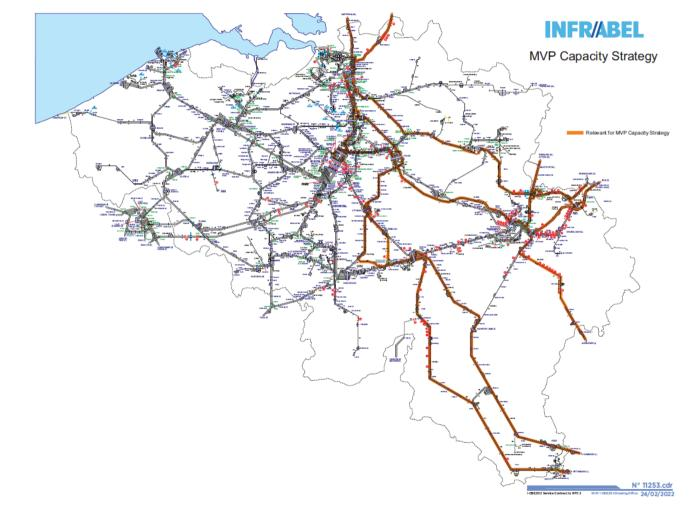


Figure 2: Geographical scope of Infrabel capacity strategy



For the first Capacity Strategies IMs are able to individually decide on the geographic scope to be considered in the Capacity Strategy. All participating IMs therefore agreed on a certain part of their network to be included.

For Infrabel, the geographical scope of the first TTR capacity strategy published by Infrabel can be viewed on the map above. The lines are chosen mainly based on two criteria:

- International focus
- Neighbouring IMs position on cooperation in this early phase of TTR implementation

Relevant Border Points

A list of border points to be included in the geographic scope of the Capacity Strategy has been agreed between the participating IMs:

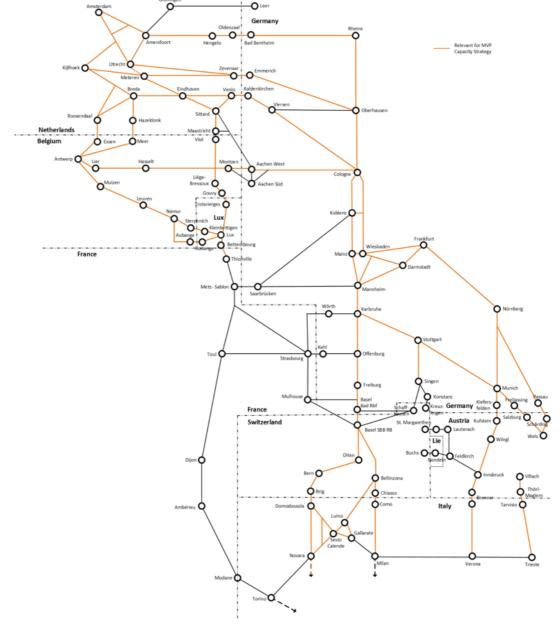
	Infrabel	
ProRail	Roosendaal– Essen;	
	Meer/ Hazeldonk (HSL)	
	Visé/Eijsden	
DB Netz	Aachen-West/ Montzen	
	Aachen-Süd/Hergenrath	
ACF	Aubange/Rodange, Kleinbettingen/Sterpenich, Gouvy/ Troisvierges	
SNCF Réseau	Aubange/Mont-St.Martin	

Geographic Scope (International)

The first TTR Capacity Strategy has been elaborated by a group of IMs, in order to stress the international character of TTR end products, and to test to which extent a common document can be pushed beyond borders to the benefit of consistency, coherence, and customer-friendliness. This common document contains an extensive summary of the capacity strategies of the concerned IMs. The approximate geographical scope of this common project (TTR minimum viable product) can be seen here:







Schematic Map MVP Capacity Strategy

Figure 3: Geographical scope of common international capacity strategy



1. Expected capacity of infrastructure in TT2026

Every network has a nominal (or theoretical) capacity from which long-duration TCRs and standard maintenance windows have to be subtracted. This leads to the effective capacity for a given timetable year, which is the capacity that can actually be used to plan train paths and TCRs (other than long duration TCRs).

1.1 Available Capacity Description

In this chapter, projects having an impact on the available capacity in the respective Timetable year are considered. Unlike TCRs the projects to be named here will lead to permanent change (additional or reduced)of the available infrastructure. The selection of the infrastructure measures to be considered are based on each IMs experts' judgement considering relevant aspects of the infrastructure such as the location of the measure.

For this second Capacity Strategy, projects with additional available capacity) or reduced capacity effects in TT-year 2023 to 2026 will be added. Subsequent Capacity Strategies will be updated with projects leading to capacity effects in each respective timetable year.

The projects listed in this chapter fulfil the following criteria:

- The project has a permanent impact on the available capacity, unlike TCRs (Chapter 2),
- The project unfolds its effect on capacity between Timetable 2023 and Timetable 2026. Subsequent Capacity Strategies will provide annual updates,
- The projects have a significant size and are located on network segments relevant for international traffic, whereby each Infrastructure Manager evaluates the fulfilment of these criteria on its own.



1.2 Additional Available Capacity

A common table structure has been defined which specifies the level of details of the required information about the infrastructure measures taken into consideration.

Country	Network	Description	Effect	Impact on	Remark
	Segment			Capacity as of	
Belgium					
	L165	New switches in in	Possibility of	04/2023	Definitive
	Bertrix –	Signeulx	shorter Single		
	Y.Aubange		Track Operations		
			for maintenance		
	L162/1	New link between	New diversion	12/2024	Definitive
		L165/1 and L162 in	route for freight		
		Libramont	traffic		

1.3 Reduced Capacity

The same table structure as for additional available capacity applies (see 2.2). It is noted that reduced available capacity refers to measures resulting into permanent capacity reductions in contrast to Temporary Capacity Restrictions (TCRs), which will be considered in the chapter "Temporary Capacity Restrictions".

Country	Network	Description	Effect	Impact on	Remark
	Segment			Capacity as of	
Belgium	L144	Single track operations	Limitations on available capacity	immediate	Long term
			available capacity		

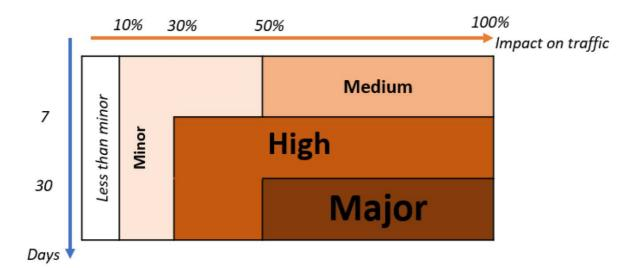
2. Temporary Capacity Restrictions

2.1 Principles for TCR Planning

The goal of this chapter is to describe the principles and typology for the planning of TCRs on the Infrabel network and the coordination process linked to it.

Infrastructure Managers are required to plan TCRs following "Annex VII":

Annex VII sets the frame for TCR-planning, the aim of which is to promote early planning, international coordination among Infrastructure Managers, transparency towards customers and planning stability, thereby pursuing the goal of an increased performance and competitiveness of rail services.



2.2 Maintenance Windows

2.2.1 Introduction

The maintenance of the infrastructure is repetitive in nature. Every asset must be maintained regularly with a frequency fixed by the regulation. Therefore planning can be based on this regularity and does not have to start from scratch every time. By elaborating a regular planning, maintenance is facilitated, which will positively affect the availability of the infrastructure.

Tying the planning of maintenance to a recurring principle also means that less effort is required to create the planning. This will make the planning process more efficient. The rotation plan is part of the Capacity Strategy and the Capacity Based Planning (CBP) is developed to ensure that sufficient capacity



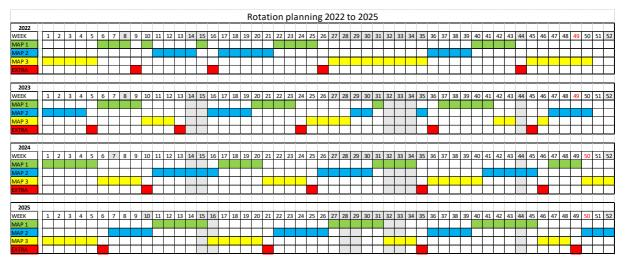
is available to carry out the maintenance. At the same time, alternative routes for freight and longdistance passenger services are safeguarded.

2.2.2 The Rotation Plan

The rotation plan is build out of a number of maps and a rotation schedule. The maps indicate how the trains will be rerouted in order to free up capacity for works. These maps apply on working days from Monday to Friday.

2.2.3 The Rotation Schedule

The rotation schedule looks as follows: a grouping of multiple weeks where one rotation map applies. Every year, the rotation starts with a different map in order to ensure a fair spread of maintenance windows during winter and summer periods, and vacation periods.

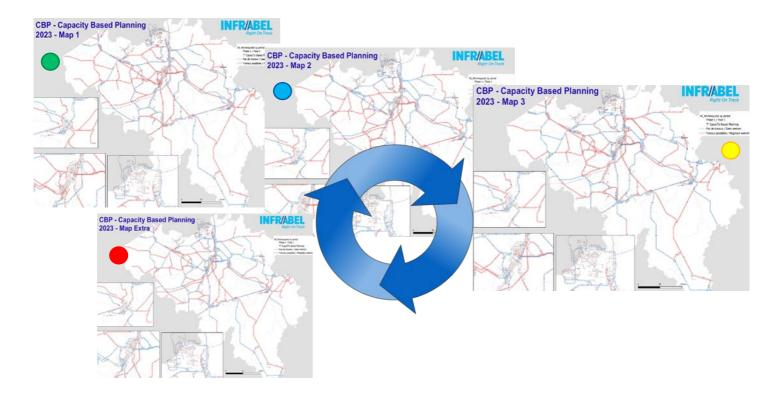


Four different rotations exist: rotation 1+2+3 apply for the vast majority of lines, while the rotation EXTRA applies for difficult to obtain infrastructure. Maps 1,2 and 3 apply on average 16 times a year, while the map EXTRA applies 4 times a year.

On the maps below, the red lines represent the capacity reserved for nightly maintenance windows, while the blue lines represent the capacity left free for freight and passenger flows.







2.2.4 Amplitude of maintenance Windows

In 2022, the amplitudes of the maintenance windows are identified between the passage of the last commercial passenger train and the first commercial passenger train. From 2023, Infrabel will gradually extend the range of maintenance windows to 6 hours.

2.2.5 Capacity Based Planning (CBP)

The CBP is the precise planning of the rotation scheme for the year in question. After the planning of the long-term TCRs, major projects and works with a high capacity impact, i.e. after the planning of phase 1 TCRs (see art. 2.3), the rotation scheme for the year in question is adapted to take into account these constraints. We then obtain the Capacity Based Planning for year A. From this moment on, Infrabel can plan the minor TCRs in the maintenance windows both for the maintenance of its assets and for preparatory or finishing work for renewal or modernisation projects on its network.

2.2.6 Maintenance on lines not included in the rotation plan

This concerns either regional lines on which there is no freight traffic or, on the contrary, major freight routes on which there is no alternative way of diverting the flow of freight.

- For lines with **no freight traffic**, Infrabel provides systematic nightly work windows. This ensures that maintenance is possible.





- For lines with **a lot of freight traffic** at night and for which there is currently no alternative, maintenance has to be planned separately, via daytime windows or weekend windows.

2.2.7 Planning of TCRs in CBP

Minor TCRs are planned in the maintenance windows (see planning phase 4 Art. 2.3.) and this is done both to ensure the maintenance of assets and to prepare or finish work for renewal or modernisation projects of the network.

During this phase, the maintenance windows can be adjusted:

- Either reduced if the minor TCR amplitude is less than the maintenance window. The residual capacity is then de facto freed up and can be used for the allocation of ad hoc train paths.
- Or extended if the residual capacity after the path allocation procedure allows it, without impact on the allocated paths.

2.3 TCR Planning

2.3.1 Main Phases

Infrabel plans the TCRs in different coordination phases, in order to align the planning of the different types of TCRs with the particularities of Infrabels network, with its needs in terms of resources and with the needs of applicants in terms of information, as well as in compliance with Annex VII of Directive 2012/34/EU.

RNE TRCs Definitions	Consecutive days	Impact on traffic (estimated traffic cancelled, re- routed or replaced by other modes of transport)	Planificat coordinat	ion ion phases	and
Major impact TCR	More than 30 consecutive days	More than 50% of the estimated traffic volume on a railway line per day			
High impact TCR	More than 7 consecutive days	More than 30% of the estimated traffic volume on a railway line per day	Phase 1		
Medium impact	7 consecutive days or less	More than 50% of the estimated traffic volume on a railway line per day		Phase 2	
Minor impact TCR unspecified		More than 10% of the estimated traffic volume on a railway line per day			Phase 3
Less than Minor TCR impact	unspecified	Less than 10% of the estimated traffic volume on a railway line per day	Phase 4		
Not Defined unspecified		No impact	Phase 5 ¹		

¹ Phase 5 integrated in the short term process



Phase 1: Major construction projects with a major impact on train circulation and any capacity restrictions affecting a foreign network.

- Total Line Closure of 4 consecutive days or more
- Single Track Operation for 7 consecutive days or more.
- Non-accessibility of a railway connection 4 consecutive days or more
- Total Line Closure with impact on neighboring IMs (See Map in 2.3.3.)
- Other work with a major impact on capacity
- Work not respecting the recommendations of the RUs

Including nights and/or WE for preparation and finishing works and Temporary Speed Restriction

Phase 2: Works with impact on train traffic on weekends (consecutive weekends)

- Total Line Closure less than 4 consecutive days (WE, long WE and/or public holiday)
- Non-accessibility of a railway connection less than 4 consecutive days
- Single Track Operation for 1 day to 6 consecutive days including at least one working day
- Works lasting several consecutive weekends of total line closure

Including nights and/or WE for preparation and finishing works and Temporary Speed Restriction

Phase 3: Works with impact on train traffic on weekends (individual weekends)

- Total line closure on individual weekends on lines other than those dealt with in phase 1 and 2 (including the planning of the outages for preparation of the works and linked temporary speed restrictions)
- Continuous single track service during the weekend or on public holidays

Including nights for preparation and finishing works and Temporary Speed Restriction

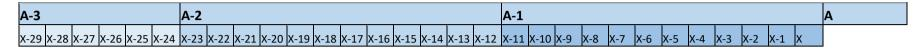
Phase 4: Works with impact on train traffic during nights or days

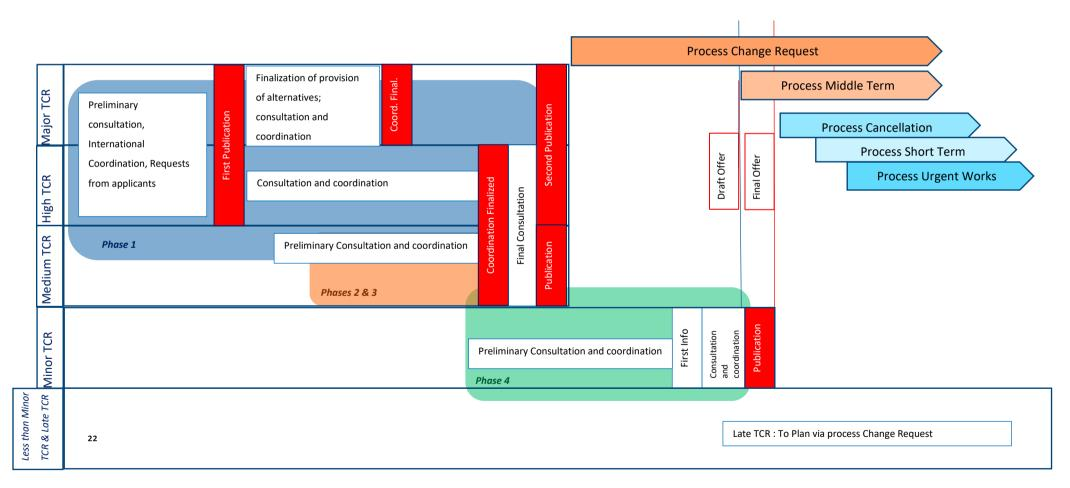
- Total line closure during the night or during the day outside peak hours
 - Single track services outside peak hours
 - Including Temporary Speed Restriction

Phase 5: Works without impact on the circulation Works planned in the short term within the residual capacity without impact on traffic



2.3.2 TCR process – timeline





2.3.3 Description of the process of planning and coordination of long-term works

2.3.3.1 Definition of the planning and coordination phases of the TCRs

Phase 1:

The TCR-planning and coordination in phase 1 deals with major TCRs, high TCRs, medium TCRs of 4 consecutive days or more and all medium TCRs that impact foreign networks. To facilitate the planning and coordination process, Phase 1 is divided into three sub-phases.

• Phase 1.1. - Preliminary Phase

During this phase, Infrabel draws up a list of important modernisation projects without necessarily having a precise schedule yet.

• Phase 1.2 - Planning

During this phase Infrabel plans the TCRs related to these major projects and adds the TCRs related to the other renewal and modernisation projects.

• Phase 1.3 - Coordination

During this phase, Infrabel coordinates all the TCRs that correspond to the definition of "Planning and coordination phase 1".

Phase 2

Phase 2 planning and coordination of TCRs deals with medium TCRs of less than 4 consecutive days, which do not fall under the criteria of Phase 1.

The medium TCRs to be considered in Phase 2 are medium TCRs that cannot be separated.

These are, for example, several total line closure-weekends which, in the context of the same modernisation or renewal project, cannot be separated.

Phase 3

Phase 3 TCR planning and coordination deals with medium TCRs of less than 4 consecutive days, which do not have an impact on foreign networks and can be planned individually.

Phase 4

Phase 4 TCR planning and coordination deals with minor and less than minor TCRs.



2.3.3.2 Long Term Planning

Long-term planning is based on :

- Infrabels multi-annual investment plan;
- Long-term programmes for major projects;
- Long-term programmes for renewal works (classic major works);
- All available information relating to major construction projects announced in the long term that may have an impact on traffic (government projects, SNCB-Stations modernisation projects for stations and major private projects located near the railway lines, etc.).

Phase 1

Between X-60 and X-30 (phase 1.1)

Infrabel identifies the major modernisation projects planned for year A. This identification concerns projects that are considered to have a high capacity impact (projects that fall into the category of major and high TCRs). This identification also covers projects or phases of projects of lesser duration but which have an impact on neighbouring networks and/or which impact on lines used by international trains either on the RFC (Rail Freight Corridor) or on the HSL (High Speed Lines). This identification also covers the facilities or access to facilities necessary for the operation of this type of traffic. This corresponds to part of the medium TCR. When the impact of these TCRs is not limited to its own network, Infrabel initiates the international coordination process with the Infrastructure Managers affected.

When identifying the major projects of Phase 1.1., Infrabel takes into account, on the basis of the general recommendations and the Corridor Book Process, the recommendations in terms of diversionary routes and other alternatives for all applicants, in a balanced and non-discriminatory manner.

X-30

Infrabel provides initial information to the applicants about the major TCRs and, as far as possible, the relevant information known about the other phase 1 TCRs. This initial information is provided at the half-yearly spring meeting.



X-29 to X-27

The applicants analyse this initial information and send Infrabel their requests, remarks or proposals for alternatives (another execution period or another operating mode). Infrabel takes these requests into account as reasonably as possible in order to plan these TCRs. Infrabel initiates the consultation process in order to ensure that the TCRs are coordinated in such a way as to limit, as reasonably as possible, the impact on capacity and on the applicants.

X-27 to X-24

Infrabel plans all the TCRs of Phase 1.1. and adds other renewal, modernisation and extension projects to its network (Phase 1.2.). When the impact of these TCRs is not limited to its own network, Infrabel starts the international coordination process with the Infrastructure Managers affected. When planning Phase 1 TCRs, Infrabel takes into account, on the basis of the general recommendations and the Corridor Book Process, the recommendations in terms of exclusion and diversionary routes and other alternatives for all applicants, in a balanced and non-discriminatory manner. Infrabel shall communicate to the applicants, in the form of a list/schedule, the majors, high and medium TCRs with an impact on foreign networks, known, and in the form of maps showing part of the projects with a high capacity impact, with concerned details.

For the projects with a high capacity impact planned in phase 1, Infrabel invites the applicants to participate in the biannual meeting in November. At this meeting, the various projects are presented to the applicants with a view to an exchange between the parties. Clarifications and answers to the applicants' questions can be given live by Infrabel and will be recorded in the minutes of the meeting.

Remark:

At the request of the applicants, Infrabel provides a comparison of the conditions encountered, with at least two capacity restriction alternatives. Infrabel will then draw up these alternative scenarios together with the applicant on the basis of the information provided by the them at the time of their applications.

For each scenario, the comparison must include at least the following elements

- The duration of the capacity restriction ;





- The expected indicative infrastructure charges (based on current charges);
- Available capacity on diversionary routes;
- Alternative routes available;
- Indicative journey times.

Before making a choice between the alternative capacity restriction scenarios, Infrabel consults interested applicants and takes into account the impact of the different scenarios on these applicants and on service users. This consultation is carried out in consultation meetings with the potentially concerned applicants.

Criteria for diverting traffic and redistributing capacity for major TCRs

For major TCRs on the core network, Infrabel will determine the types of traffic that can be diverted, taking into account the criteria published in the Network Statement.

The application of these criteria is discussed with the applicants during the consultation meetings relating to the TCRs concerned. At these meetings, for major TCRs, the provisional allocation of remaining capacity for the different types of rail services is communicated to the applicants.

X-24

Infrabel assures the first publication of the major, high and medium TCRs with impact on foreign networks on its website (TCRs of phase 1).

Between X-24 and X-23

On the basis of the published TCRs and the comments of the applicants, Infrabel initiates the consultation process in order to coordinate the TCRs in such a way as to limit, as far as possible, the impact on capacity and the applicants.

X-23 to X-20

On the basis of the results of the various consultations, Infrabel finalises the coordination of the TCRs of phases 1.1 and 1.2 that have been validated and adds, if necessary, other projects for the renewal, modernisation and extension of its network (Phase 1.3). In the event of conflicts between TCRs, IMs must ensure that these conflicts are resolved. When coordinating Phase 1 TCRs, Infrabel shall take into account, on the basis of the general recommendations and the Corridor Book Process, the



recommendations in terms of diversionary routes and other alternatives for all applicants in a balanced and non-discriminatory manner.

X-18

Infrabel invites applicants to participate in the June biannual meeting.

With regard to the Phase 1 TCRs

Infrabel informs the applicants of the result of the coordination of the TCRs and publishes an update of the planning of these TCRs, in the form of an Excel-list and maps. The maps only include a part of the projects with a high capacity impact.

If, following the coordination of the Phase 1 TCRs, changes have been made to the planning, the consultation process is triggered a second time in order to ensure the validation of the coordination.

The TCRs that have not been modified in Phase 1.3 are validated.

TCRs that have been modified in terms of date, increase in duration or increase in impact on traffic will be presented to the applicants for further validation. Modifications that reduce the duration of the TCR or that reduce the impact on traffic are communicated to the applicant but are not subject to a new validation.

Infrabel provides the applicants with a first draft list of infrastructure constraints, linked to the TCRs of Phase 1.

Infrabel, in collaboration with the applicants, determines the major projects that will be the subject of a monitoring file (SIRU)² and an STS³ working group.

² SIRU: Specific Information for Railway Undertakings. Document drawn up by Infrabel to monitor major projects and/or projects with several execution phases that have a differing impact on capacity. Additionally, the concerned meetings are called "SIRU meetings".

³ Special train service organised jointly between Infrabel and the applicant(s) concerned in the event of a TCR not integrated into the service timetable and affecting the basic train service.



from X-18 to X-13.5

Infrabel finalises the coordination of the TCRs of Phase 1.

Infrabel draws up the monitoring files for the major projects (SIRU) and monitors them in the subsequent processes via a working group and regular meetings.

X-13

For TCRs planned in phase 1, Infrabel invites the applicants to participate in the November biannual meeting and confirms to the applicants the planning, coordination and validation of major, high and medium TCRs with impact on foreign networks.

X-12

Infrabel publishes the updated major and high TCRs and the medium TCRs with impact on foreign networks via its website.

For each type of TCR, Infrabel publishes the following details:

- The period,
- The duration,

- The affected line section,

- If applicable, the time losses due to temporary slowdowns, the routes kept free for the organisation of diversions and the capacity on these routes.

Infrabel publishes the list of infrastructure constraints linked to this type of TCR. Infrabel will take these constraints into account when preparing the annual service.

From X-12 onwards, any modification to be made to the published major, high or medium TCRs or any addition of a new TCR of this type ("Late TCR") must be subject to the specific change request process.



from X-23 to X-18

Infrabel plans the TCRs for phases 2 and 3 and, on the basis of the general recommendations and the Corridor Book Process, and takes into account the recommendations in terms of diversionary routes and other alternatives for all applicants in a balanced and non-discriminatory manner.

X-18

Infrabel invites the applicants to the June biannual meeting.

Infrabel informs the applicants of these TCRs by sending them a list / Excel schedule and map overviews. These maps only include a part of the projects with a high capacity impact.

On the basis of this information and depending on the comments of the applicants received, Infrabel launches the consultation process in order to validate the coordination of the TCRs of phase 2 and 3.

from X-18 to X-13.5

Infrabel finalises the coordination of the TCRs of Phases 2 and 3. If necessary, Infrabel integrates these TCRs into the monitoring files for major projects (SIRU).

X-13

For the TCRs planned in phases 2 and 3, Infrabel invites the applicants to the November biannual meeting and confirms to the applicants the planning, coordination and validation of the TCRs planned in these phases.

X-12

Infrabel publishes the medium TCRs via its website in the form of an Excel list/schedule.

For each type of TCR, Infrabel publishes the following details:

- The period,

- The duration,

- The section of line affected,



- If applicable, the time losses due to temporary slowdowns, the routes kept free for the organisation of diversions and the capacity on these routes.

Infrabel will update the list of infrastructure constraints, including the constraints linked to the TCR planned in phases 2 and 3. Infrabel will take these constraints into account when preparing the annual service.

From X-12 onwards, any modification made to the published Major, High or Medium TCRs or any addition of a new TCR of this type ("Late TCR") must be subject to the Change Request process.

Phase 4

from X-11 to X-8

Infrabel plans the TCRs for phase 4 (minor TCRs and less than minor TCRs not planned in the previous phases) and takes into account, on the basis of the general recommendations and the Corridor Book Process, the recommendations of all applicants on diversionary routes and other alternatives, in a balanced and non-discriminatory manner.

from X-6.5 to X-4

Infrabel communicates the schedule of minor TCRs and less than minor TCRs to the applicants

Infrabel publishes on its website at X-6, in the form of an Excel list/schedule, for minor and less than minor TCRs, the following details:

- The period,
- The duration,
- The section of line affected,

- If applicable, the time lost due to temporary slowdowns, the routes kept free for the organisation of diversions and the capacity on these routes.

The consultation of applicants on Minors TCR is part of the medium term process, starting from X-6.

Infrabel publishes the updated list of infrastructure constraints for the timetable service.



Annual planning for year A

At X-6, Infrabel publishes the complete annual planning for year A. This includes all known major, high, medium, minor and "less than minor" TCRs. On the same date, Infrabel publishes the list of infrastructure constraints to be taken into account when drawing up the annual service.

2.3.4 General Recommendations and Corridor Book Process

Introduction

As part of its task of providing information on the temporary capacity restrictions necessary to maintain, renew and extend its network, Infrabel draws up a schedule of works taking into account these TCRs and the routes or corridors that must remain free of any capacity constraints in order to ensure the continuity of traffic.

In order to facilitate the planning of the works and to facilitate the consultation process, general recommendations are agreed between Infrabel and the applicants. Infrabel uses these general recommendations as a basis for determining which corridors should remain open and for coordinating the annual planning of the works. The TCRs and the routes left open are published annually in the form of a Corridor Book. This Corridor Book is made available to applicants on the Business Corner.

Design

The general recommendations are drawn up in consultation with and validated by all applicants. These general recommendations include, among other things

- The overview of the corridors, axes and/or track sections that must remain free when other track sections are unavailable.
- Guidelines on the number of times that a relation or rail flow can be obstructed by simultaneous TCRs.
- Specifically for the passenger sector:
 - A map showing by line or section which periods are preferred for planning long weekday daytime TCRs.
 - Guidelines on when sections of track or lines should remain open so as not to impede the flow of passengers to tourist attractions (coastline, theme - and wildlife parks)



When designing the annual Corridor Book, Infrabel takes into account the general recommendations and the commercial needs of each applicant in a balanced and non-discriminatory way. It also takes into account its own interests and priorities, which are essential for maintaining a safe and efficient network.

Examples:

- Avoid planning capacity restrictions on heavily used routes during the summer period
- In the event of a capacity restriction on a line/section, ensure that the alternative routes proposed in the recommendations can absorb the diverted flows

Wherever possible, the annual Corridor Book will propose several alternative route scenarios for the planning of the same TCR.

Usage

The general recommendations are published on the Business Corner and form a working basis for the planning and coordination process of the TCRs for year "A". Infrabel takes these recommendations into account in order to ensure stability in terms of the possibilities of using the alternatives. On this basis, Infrabel draws up and publishes the Corridor Book for the year in question. The annual Corridor Book indicates on the one hand the validated temporary capacity restrictions and on the other hand the planned routes for the organisation of diversions and alternatives. The Corridor Book is a dynamic tool which is first published at X-12 and is used during the path allocation process and the updates at X-4 after the final offer. It is then updated according to changes in the schedule, including those resulting from change requests to the TCRs.

It must be noted however that for certain points and sections in the network, there is no possible rail alternative to reach the destination.

For each phase of planning and coordination of the TCRs, Infrabel checks, on the basis of the general recommendations, whether it is possible to keep traffic flows free via the recommended alternative routes. If none of the scenarios set out in the general recommendations is available, Infrabel will inform the applicant(s) concerned. This information is given at the various half-yearly meetings, consultations or specific meetings:

- at X-30, X-24 and/or X-18 for TCRs planned in phase 1





- - at X-18 and/or X-12 for RCWs planned in phases 2 and 3
 - at M-6 for RCWs planned in phase 4.

In case of disagreement following this consultation, the applicant can activate the escalation process.

2.3.5 International Coordination

If the impact of TCR is not limited to Infrabel's network alone, the infrastructure managers concerned, including the infrastructure managers who might be affected by the change of train routes, shall coordinate capacity restrictions among themselves. Infrabel shall share all information on the planned TCRs (period, duration, section of line affected, possible impact on capacity and plans for cancellation, rerouting of train paths or replacement by other modes) with IMs, applicants and major service facility operators likely to be affected by the TCRs.

Infrabel coordinates the concerned TCRs on two levels (X-33 – X-24):

- Coordination between the IMs via the RFC RALP, NSM or NS-B: for TCRs located on these Rail
 Freight Corridor lines
- Coordination via the established IM trilateral working groups for all TCRs impacting the borders (freight and passenger combined):
 - o DB-Netz, Infrabel, ProRail
 - o SNCF Réseau, Infrabel, CFL/ACF

As these meetings have a regular and recurrent character, no leading IMs have been designated.

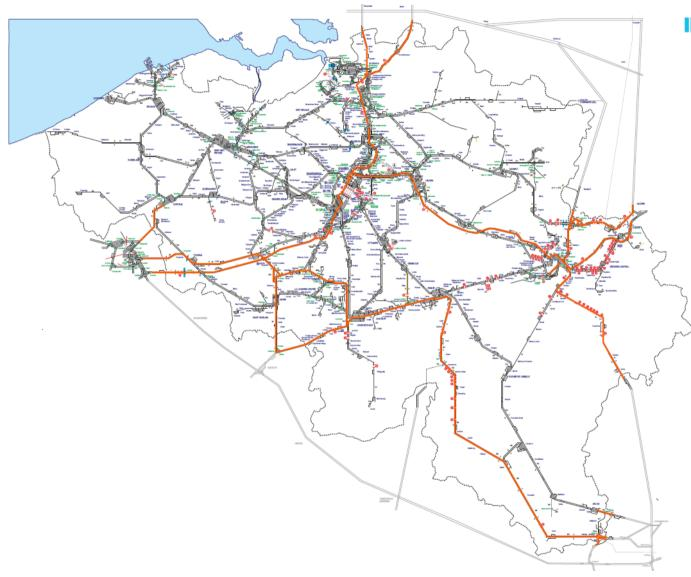
To determine where TCR's have to be located on the network in order to have an impact on the neighbouring network, a perimeter per trilateral working group has been agreed upon.

In phase 1 the following perimeter for TCRs with International Impact to be coordinated with neighbouring IMs has been defined:











I-CBE.33 Travaux / Werken International impact line

2.4 Expected Major impact TCRs

With expected major impact TCRs, we want to provide an overview of "once-in-a-lifetime"-TCRs that are already known years ahead of their realization. In general, relevant criteria to select the TCRs to fall in the category of "Crucial Major Impact TCRs" are the impact on capacity and the location of the TCR

Country	Network Segment	Purpose	Duration	Start (quarterly level)
Belgium	L162	Different single track operation to increase capacity between Namur and Luxerbourg	Several years	12/2027
	L161 / L162	RER - Ottignies	Several years	12/2029



//

3. Traffic Planning Principles and Traffic Flows

3.1 Traffic Planning Principles

The goal of this chapter is to provide the national planning principles for traffic flows and their incorporation in the future capacity model and capacity supply. For timetable 2026, it has been agreed to offer a capacity model and supply based on TTR principles on a reduced scope.

3.1.1 Capacity Model and Supply Scope

The scope can be defined on two levels:

- Geography
- Complexity

Geography

The lines for which a capacity model and supply for timetable 2025 and 2026 will be drafted have been limited to the lines included in the TTR pilot Amsterdam-Brussels and focus on the trains with international relevance (thus not only international trains). The most important reason for this is that Infrabel wants to make use of the RNE tool ECMT to publish and update the capacity model, in order to provide an international overview. At this stage however, the tool is not stable and user-friendly enough to allow the creation and updating of capacity models beyond the chosen geographical scope. An interface is scheduled to be developed between Infrabel planning tools and ECMT, which will enable us to increase the scope significantly when proved successful.

The exact lines:

L12	Essen-grens – Y Mariaburg
L12-1	Y. Sint-Mariaburg – Y. Driehoekstraat
L27A	Y Driehoekstraat – Y Schijn
L12	Y.Sint-Mariaburg – Y.Luchtbal
L25	Y.Luchtbal – Antwerpen Centraal



L4	Y Luchtbal – Meer Grens
L25	Antwerpen-Centraal – Y. Abeelstraat
L25N	Y. Abeelstraat – Y. Albertbrug
L36N	Y. Albertbrug – Brussel-Noord
LO	Brussel-Noord – Brussel-Zuid

Complexity

The goal of the TTR Capacity Model and Supply is to show the available capacity on any given day. This means that on days for which TCRs have been scheduled, an alternative model and supply are elaborated. However, as this increases the complexity of the conception of the capacity model and supply greatly, in the first phases, Infrabel will offer the available capacity in the model and supply only on a standard non-TCR day. On top of this, a limited number of variants will be provided in case of TCRs with international consequences, harmonised between Infrabel and ProRail. These will be published in ECMT if the development of the tool is adequate. In other cases these will be published in pdf form.

3.1.2 Capacity Model and Supply Principles

Status

As not all TTR process elements can already be implemented for timetable 2026, most notably because of the missing legal framework, the capacity model that Infrabel will develop will only have an advising character.

Concept

Infrabel intends to deliver a market driven capacity model and supply, which we intend to achieve by using the following elements:

- Historical data
- Capacity Needs Announcements (CNA)





For the historical data, we will base ourselves on:

- a growth prognosis for the entire network based on real train runs divided into five daily timeframes, as for TT2018:
 - o the two peak hours
 - 06:00 09:00
 - 16:00 19:00
 - o day time: 09:00 16:00
 - evening: 19:00 22:00
 - o night time 22:00-06:00
- planned and finalised train runs over the last 3 timetable years, including evolutions detected.

Both models are then compared to make final decisions per line or O/D.

For the Capacity Needs Announcements, we will invite all possible applicants to share their assessments for future traffics. For TT2025, this was done in pilot mode, in order to test the CNA process and the newly developed module in the ECMT-tool. For TT2026, the exact modalities will be communicated in due time after the evaluation of the TT2025 CNA pilot phase.

The elements described above give direction to the volume of capacity needed and the parameter sets used to construct the standard catalogue paths used as a basis for the capacity model and supply. These elements will be, just as will be the case with the border times, harmonised with ProRail, and in later stages, with all neighbouring IMs. These parameter sets may differ from line to line and axis to axis, but are not rigid in nature. The goal of the standard catalogue paths is to optimise the available capacity in a manner that allows optimal use by the concerned clients. Paths requested and used should take into account and be in line with the capacity model and supply. This means that optimisation and adaptation to specific customers' needs remains possible to a certain degree, on a case-by-case basis. On top of this, the capacity model and supply does not intend to pre-plan all available capacity, but to allow sufficient room for a pragmatic and flexible use.





3.2 Traffic Flows

The goal of this chapter is to provide an analysis of rough demand forecast based on the traffic flows at time of writing and known or possible adjustments in the future. This includes an overview of border sections where an overview is provided to show the harmonisation level with our neighbouring networks on hourly pattern level (per direction).

Infrabel	DB Netz					
Montzen	Aachen-West					
5 hourly freight paths	5 hourly freight paths					
Hergenrath	Aachen-Süd					
1 long distance passenger train path						
1 regional passenger train path						

Infrabel	ProRail			
Essen	Roosendaal			
3 freight slots per hour north to south – 2 freight	slots per hour south to north			
1 regional passenger slot per hour				
Meer Hazeldonk				
Regular high speed services (2 per hour)				
Regular long distance passenger services (2 per hour)				
Visé	Eijsden			
1 hourly freight slot				
2 hourly regional passenger slots				

Infrabel	ACF/CFL
Aubange	Rodange
1 hourly freight slot	
Athus	Rodange
0,5 hourly freight paths	
2 hourly regional passenger slots	
Sterpenich	Kleinbettingen



3 passenger slots per hour	
- 2 regional	
- 1 long distance	
Gouvy	Troisvierges
1 hourly regional passenger service	

Infrabel	SNCF Réseau
Aubange	Mont-St.Martin
0,5 hourly freight paths	



4. Validation

The Capacity Strategy for timetable 2026 is an indicative document describing the planning procedures on the Infrabel Network for the concerned timetable. The goal of this capacity strategy is to test the updated process after the first evaluation of the timetable 2025 document and evaluate the concept and the manner in which Infrabel is elaborating the document further.

M

Cecilia Maes Head of Capacity Management

Thomas Vanbeveren TTR Implementation Manager

